LAND FOR SALE



66 ACRE DEVELOPMENT PARCEL

State Route 13 and Halsey Road, Pulaski, NY 13142

For More Information:

Tom Lischak, CCIM

Licensed Real Estate Broker 315.254.2027 tlischak@bridgewaycr.com

Davis Yohe

Licensed Real Estate Salesperson 315.254.2027 davis@bridgewaycr.com



Land For Sale

State Route 13 and Halsey Road, Pulaski, NY 13142



OFFERING SUMMARY

Sale Price:

\$995,000

Sixty plus acres with public utilities. Utilities at site. Frontage on Rt. 81 in Pulaski, NY with easy public access. Highly visible location with great potential. Ideal for retail or distribution center. Easy highway access.

PROPERTY HIGHLIGHTS

Price / Acre:

\$14,884

- Sixty Plus Acres
- Public Water & Sewer
- Gas & Electric
- Just South of FX Caprara Dealerships
- Frontage on Route 81
- Excellent Development Opportunity

Lot Size: 66.85 Acres

Market: Syracuse

> Tom Lischak, CCIM 315.254.2027 tlischak@bridgewaycr.com



Aerial View

State Route 13 and Halsey Road, Pulaski, NY 13142

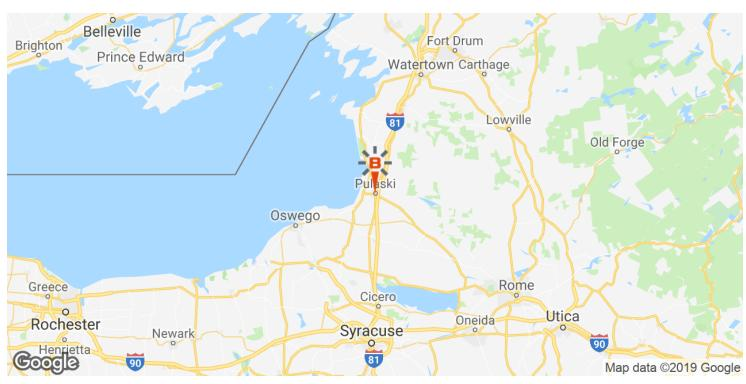


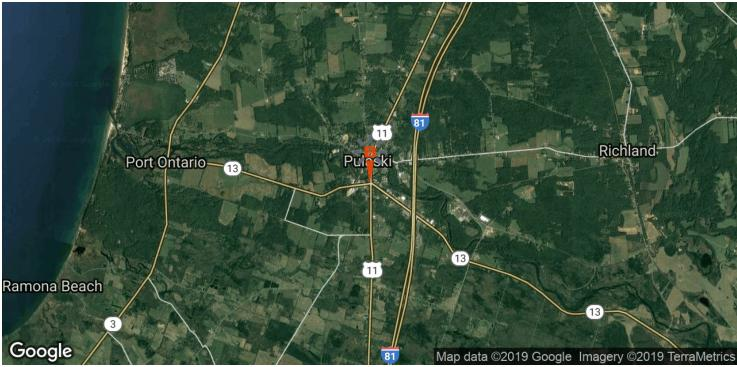
Tom Lischak, CCIM 315.254.2027 tlischak@bridgewaycr.com



Location Maps

State Route 13 and Halsey Road, Pulaski, NY 13142



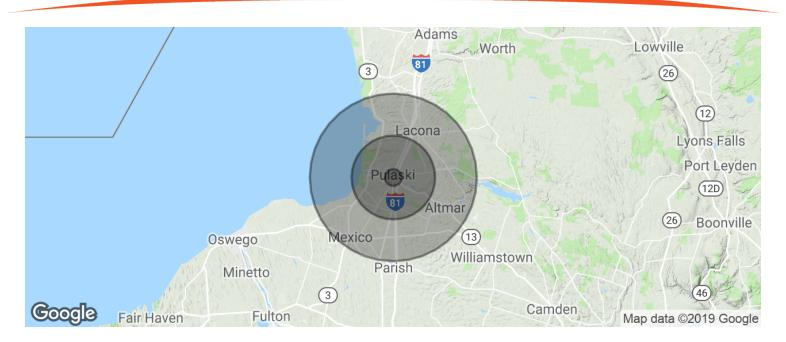


Tom Lischak, CCIM 315.254.2027 tlischak@bridgewaycr.com



Demographics Map

State Route 13 and Halsey Road, Pulaski, NY 13142



POPULATION	1 MILE	5 MILES	10 MILES
Total population	183	7,531	21,569
Median age	34.8	37.2	39.2
Median age (Male)	34.6	36.7	39.2
Median age (Female)	34.9	37.8	39.1
HOUSEHOLDS & INCOME	1 MILE	5 MILES	10 MILES
HOUSEHOLDS & INCOME Total households	1 MILE 68	5 MILES 2,955	10 MILES 8,437
Total households	68	2,955	8,437

^{*} Demographic data derived from 2010 US Census

Tom Lischak, CCIM 315.254.2027 tlischak@bridgewaycr.com